

## Premiam Conference: Oil Spill Response Forum Projects

Louise O'Hara Murray

Environment Manager Oil & Gas UK

23.06.16



- Oil Spill Response Forum
  Coastal Sensitivity Mapping
  - 3 Seabirds Oil Sensitivity Index
  - 4 Monitoring Capability on UKCS
  - 5 Summary

# **Oil Spill Response Forum**

### Forum

- Created post OSPRAG
- Jointly chaired with DECC
- 2 technical Groups
- Representatives from Industry, government, SNCBs, Local Authorities

### Objective

to facilitate the development and maintenance of an effective, robust and sustainable oil spill response capability for upstream operations on the UKCS





Department of Energy & Climate Change











## **Coastal Sensitivity Mapping**



# **Coastal Sensitivity Mapping**

• 1990's Atlas Database, Coastal and Marine Resource Atlas on Magic 2003

•	•			
A		r	r	
А				

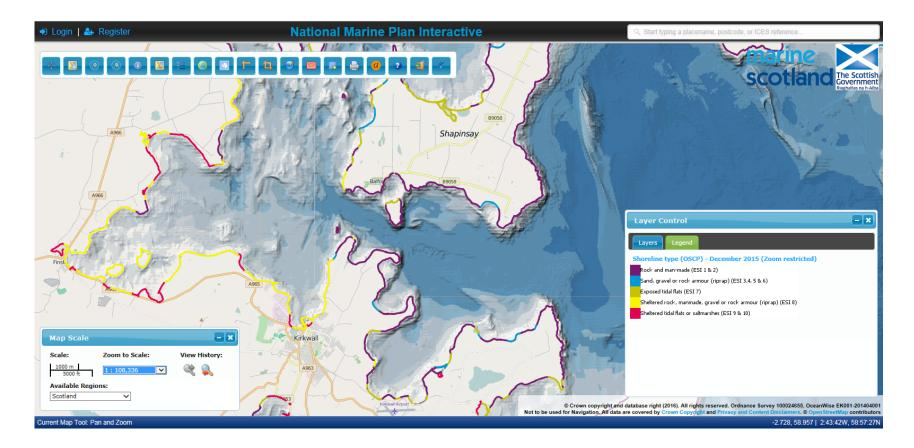
- To ensure that coastal and environmental sensitivities are sufficiently well described to enable effective spill planning and response.
- To make sensitivity information readily available to operators, regulators and responders.

NOAA methodology
of BP data
th NMPi steering group
Scotland upload on to NMPi

## **Coastal Sensitivity Mapping Layers**

- Habitats (6 layers): Marine Protected Areas (SAC's, SPA's, MPA's, SSSI, RAMSAR) and Shoreline Type (NOAA ESI)
- 2. Socio-economic (14 layers), beaches, renewables, fisheries, listed buildings
- 3. Biological Receptors seals (18 layers), waders, wildfowl, cormorants and divers, breeding seabirds

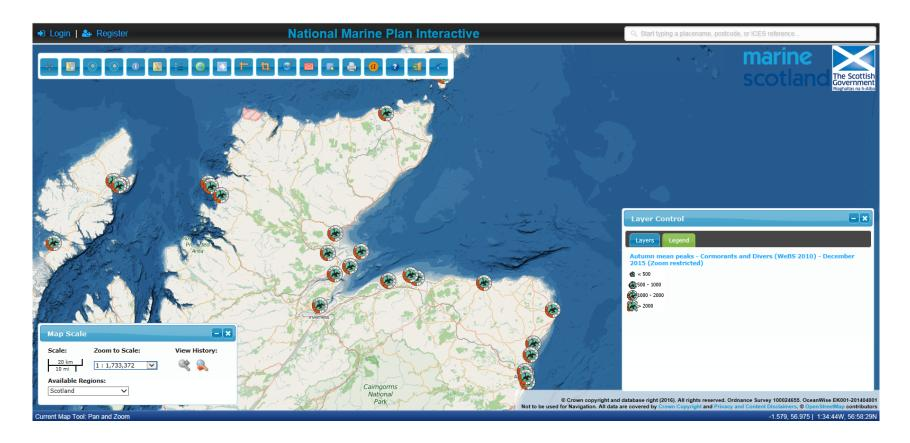
## **Coastal Sensitivity Mapping – Habitat layer**



http://marine.gov.scot/



### **Coastal Sensitivity Mapping – Biological Receptors**



http://marine.gov.scot/



## Seabirds Oil Sensitivity Index (SOSI)



# Seabird Oil Spill Sensitivity Index (SOSI)

- Offshore Survey 2013
- Validation of OSI 2013-14
- OSRF Environmental Sensitivities TIG recommend the continued use of the ESAS data and accompanying seabird sensitivity maps for oil spill planning purposes and impact assessment as the currently best available data.
- **Recommended Further Work** 
  - 1. Verification by an independent  $3^{rd}$  party of the statistical analysis use  $e^{0}$ HiDef report to generate estimates of seabird densities and abunc ne
  - Calculation of the OVI for study area (and perhaps wider UKCS) using the F. 2. survey data collect post-1995 and any other suitable data sources. Com Vison of the re-calculated OVI with OVI currently is use Exploration of the applicability of the factors used in the calculat of the OVI
  - 3.

# **SOSI Project 2016**

### Data Used

- boat-based line transect data
- visual aerial line transect data
- digital video strip transect data
- ESAS database (including surveys from 2014 2015)

### Peer Review

- Steering Group: JNCC, DECC, MSS, Oil & Gas UK and BMT Cordah
- Wider Review Committee: SOTEAG, Genesis, MacArthur Green
- Peer Review: RSPB, NOIZ, Gregory Certain

### **OVI 1994**

Williams et al. (1994) OVI scores
 2A + 2B + C + D

- A = Beached Bird oiling rates (1-5) + proportion sitting (1-5)
- B = Biogeographical population (1-5)
- C = Potential recovery rate
- D = Relance on marine environnent

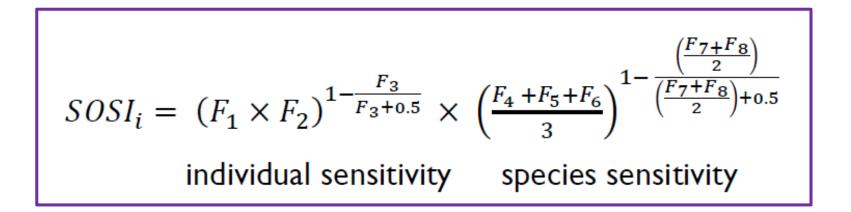
## **New SOSI Equation**

- 1. Review of the factors
- 2. Review of the equation: request use of Certain et al 2015 method
- new approach to compiling species scores in which vulnerability comprised of primary factors (*a*) and aggravating factors (*g*);
- Primary factors multiplied together to give single *a* score;
- Aggravating factors average to give single *g* score;
- Then creates species score using this formula:  $r=a1-g/(g-\gamma)$  where  $a\in 0,1,g\in 0,1,\gamma\in [0.1,1]$

# **Revised Factors for SOSI**

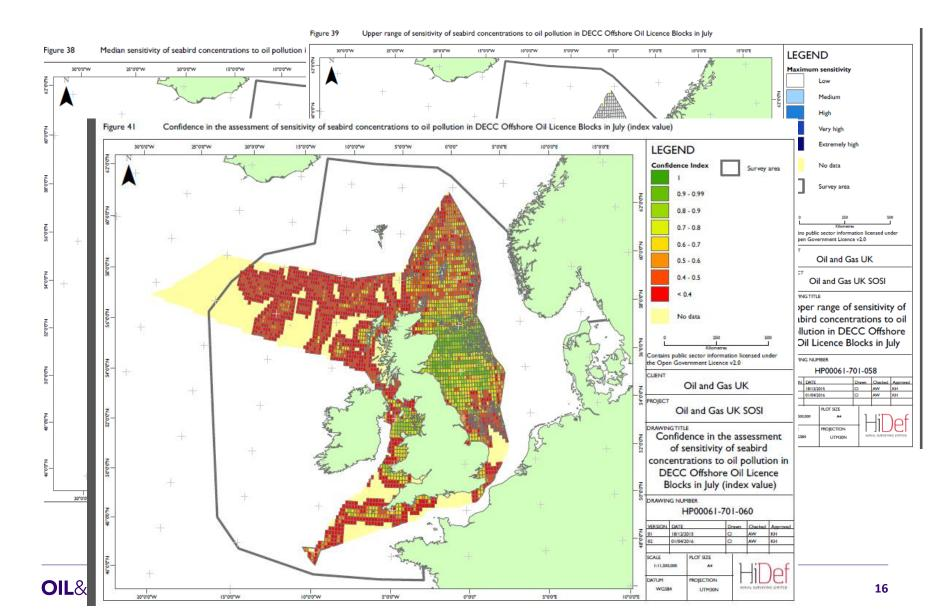
- F1 Proportion sitting on water
- F2 Proportion of tideline corpses oiled
- **F3** Habitat flexibility
- **F4** Proportion of biogeographical population in
- the UK (winter or summer separately)
- **F5** Birds of Conservation Concern status
- **F6** Presence on EU Birds Directive Annexes
- **F7** Lifetime productivity
- F8 Adult survival rate

## SOSI



- Combined with smoothed density Maps for each species (using Kernel Density Estimation)
- Calculated for each licence block
- New GIS layers of seabird sensitivity per month

## **NEW SOSI**



## Monitoring Capability



# **Monitoring Capability Assessment**

### Aim

to examine the specific requirements for monitoring during an oil spill event on the United Kingdom Continental Shelf (UKCS) and assess capability within industry and the wider scientific community to carry out environmental monitoring in response to such an event

- Consideration of monitoring requirements in the first 12hours, 24 hours, weeks and months after an incident
- Monitoring capability questionnaire results

# **Monitoring Capability**

- The types of monitoring <u>depend</u> on the risks presented by the spill which in turn will be the result of its specific circumstances, such as the location, weather, season, and the volume and type of oil
- **Type I**: Monitoring to inform the operational response procedure.
- **Type II**: Monitoring to assess environmental impacts from the spill and response procedure
- Responsible operator, Government agencies, (P)MCC, SCAT

# **Monitoring Capability results**

- Questionnaires to 10 organisations
- Supplementary research

Topics covered

- Sampling and labs
- Modelling
- Vessels
- Aircraft
- Satellites





108 83 Organisations 2 offering dispersant testing 5 ecotoxicology 18 fauna analysis

OSIS, OSCAR, OILMAP 10 organisations 1 with 24/7 response capability

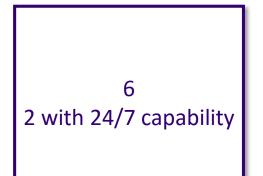
## **Monitoring Capability results**







150 31% winch and crane 12 with wet and dry labs 50% physical and/or chemical sampling capability 21% with biological sampling capability



28 aircraft 3 capable of spraying dispersant Flight time 4- 8 hours

## Summary

Oil Spill Response Forum has had success working across industry, response community with government agencies and the local authorities to deliver

- 1. Coastal sensitivity mapping for Scottish Coastline
- 2. New Seabirds at Sea Oil Sensitivity Index (using new data, new equation and based on updated factors)
- 3. Completed review of monitoring capability in UK to help inform our preparedness for an event

### http://oilandgasuk.co.uk/publications.cfm



www.oilandgasuk.co.uk info@oilandgasuk.co.uk #oilandgasuk

© 2016 The UK Oil and Gas Industry Association Limited, trading as Oil & Gas UK